

September 13, 2022

NOTICE: Public meetings will be held in-person and also livestreamed for viewing only, as possible. To view meetings remotely, please use the Zoom information listed below.

1. 9:00 A.M. Call To Order, EOC Training Room

Online: https://us02web.zoom.us/j/88530378243

By Phone: 1-312-626-6799

Meeting ID: 885 3037 8243

- 2. Pledge Of Allegiance
- 3. Approval Of Agenda
- 4. Approval Of Minutes 09/07/22

Documents:

09-07-22 MINUTES.PDF

5. Approval Of Claims For Payment - 09/14/22

Documents:

### VENDOR PUBLICATION REPORT-09.14.22.PDF

6. Consideration To Approve Interstate Power And Light Utility Permit UT-22-021

Documents:

### UT-22-021 INTERSTATE POWER AND LIGHT.PDF

 Consideration To Approve Final Plans For FM-C042(111)—S5-42 D65 Paving, Zublin Avenue To U.S. Hwy 65

Documents:

### FINAL PLANS FOR FM-C042(111).PDF

 Consideration To Approve Resolution 2022-36 Conveyance Of Interest In Real Property – Round Barn

Documents:

### 2022-36 RESOLUTION TO CONVEY INTEREST IN REAL PROPERTY-ROUND BARN.PDF

9. Consideration To Approve Quit Claim Deed Conveying Round Barn

Documents:

### QUIT CLAIM DEED TO SEWARD (ROUND BARN).PDF

- 10. Consideration To Approve Abatements From The Assessor's Office
- 11. Consideration To Approve Correction Of Utility Taxes
- 12. Consideration To Approve Recorder's Report August

Documents:

### RECORDER REPORT-AUGUST.PDF

13. Consideration To Approve Use Of The Courthouse Grounds - Life Chain

Documents:

### APPLICATION TO USE COURTHOUSE GROUNDS-LIFE CHAIN.PDF

- 14. Economic Development Update Angela De La Riva
- 15. Promotion Of Constitution Day Program Saturday, September 17th, 2022
- 16. Other Business
- 17. Adjournment/Recess
- 18. 9:30 A.M. Drainage, EOC Training Room

Online: HTTPS://US02WEB.ZOOM.US/J/82075672007

By Phone: 1-312-626-6799 Meeting ID: 820 7567 2007

### HARDIN COUNTY BOARD OF SUPERVISORS MINUTES – AUGUST 31, 2022 WEDNESDAY – 9:00 A.M. EOC TRAINING ROOM

Board Chair BJ Hoffman called the meeting to order. Supervisors Lance Granzow and Renee McClellan were present. Also attending: Darrell Meyer, Michael Pearce, Taylor Roll, Angela De La Riva, and Jolene Pieters. Attending via Zoom: Becca Junker, Lori Kadner, Cheryl Lawrence, Connie Mesch, Curt Groen, Elaine Loring, Pauline Lloyd, and Donna Juber.

The Pledge of Allegiance was recited.

McClellan moved, Granzow seconded to approve the modified agenda, striking the consideration to approve abatements from the Assessor's office. Motion carried.

Granzow moved, McClellan seconded to approve the minutes from August 31, 2022. Motion carried.

McClellan moved, Granzow seconded to approve the claims for payment for September 7, 2022. Motion carried.

Granzow moved, McClellan seconded to approve to engage with Julie Divine from Cigna for a work session to discuss the employee benefits they offer. Motion carried.

McClellan moved, Granzow seconded to approve the Sheriff Department Report for August. Motion carried.

Granzow moved, McClellan seconded to approve the Auditor Report for August. Motion carried.

McClellan moved, Granzow seconded to approve the Conservation Department change of status for the hiring of Hunter Kruse. Motion carried.

Other business: Angela De La Riva gave updates on economic development. Engineer Roll gave an update on the Federal Government and the rules on paint for roads and in 2026 they will begin testing and inspections and the additional requirements. Auditor Pieters stated that there are two school special elections on Tuesday, September 13, 2022, from 7:00 a.m. to 8:00 p.m.

McClellan moved, Granzow seconded to adjourn the meeting. Motion carried.

Meeting was adjourned at 9:10 a.m.





Hardin County

Vendor Name	Vendor Number	Total Payments
911 Custom	101134	1,016.50
Ahlers & Cooney-P.C.	61244V	1,797.50
Alliant Energy	4253V	2,900.22
Angela De La Riva	100411	90.68
Black Hawk Sprinklers Inc.	62562V	235.00
Bowman and Miller-P.C.	61337V	9,200.00
BTX Iowa, Inc	100276	125.00
Campbell Supply Co	620V	1,152.38
Century Laundry Distributing, Inc	63307V	288.75
Cintas-Chicago	2475V	192.47
City of Eldora	510V	522.34
Contech Engineered Solutions	2398V	35,928.75
Corporate Translation Services Inc dba Language Link	100375	44.12
CTI Ready Mix	101120	3,052.56
Culligan - IA Falls	100455	223.00
Dale Howard	855V	323.02
Dave Gryp Construction Inc.	1935V	6,935.00
David A Kuehner	101116	800.00
Eldora Hardware	2647V	184.00
Fareway Stores-Ia. Falls	717V	250.00
GECRB/AMAZON	2403V	452.90
Gehrke Quarries, Inc.	145V	13,867.92
Global Software / TAC10	2740V	33,313.00
Greenbelt Home Care	61807V	2,656.06
Hardin Co Tire & Service Inc	4240V	51.95
Hardin County Solid Waste & Recycling	4322V	36,080.90
Heart of Iowa	6335V	2,950.18
IACCVSO	1352V	120.00
Innovative Ag Services Hubbard	868V	3,239.72
Iowa Falls Fire Extinguisher	101136	165.00
Iowa Precinct Atlas Consortium	100392	3,000.00
Iowa Prison Industries	809V	323.40
James Dworzak	101141	2,000.00
Jasper Construction Services, Inc.	100944	62,080.00
Keltek Inc	1663V	6,586.90
LaVelle Lawn Care LLC	63690V	2,630.00
Lori S Kadner	583E	92.00
M & G Tire Service	2615V	731.60
Marcia M. Clark	100706	102.50
Medicap Pharmacy #8095	5729V	985.19
Moler Sanitation	100385	59.13
Murphy Tractor & Equipment Co., Inc	2286V	5,254.06
NACCTFO	2534V	100.00
NAPA Auto Parts	4290V	75.99
Napa Auto Parts Ackley	869V	59.78
NAPA Auto Parts Eldora	617V	3,215.88
O'Reilly Auto Parts Inc	62373V	136.93
Premier Office Equipment, Inc.	62320V	256.16
Quaker Security LLC	100507	1,275.00
Ray O'Herron Co. Inc.	100539	185.60
RC Systems- Waterloo Office Reliable1	2077V	3,078.30
Schumacher Elevator Co.	1102V	362.65 545.02
	2130V	545.92 2.055.00
Secretary of State Span On Tools / Link Enterprises LLC	2116V	2,055.90
Snap-On-Tools / Link Enterprises LLC	62194V	141.36

9/12/2022 8: 24: 45 AM Page 1 of 2

Vendor	Publication	Report
--------	-------------	--------

Payment Date Range: 09/14/2022 - 09/14/2022

Vendor Name	Vendor Number	Total Payments
Star Equipment Ltd.	4437V	2,370.00
State Hygienic Laboratory	100039	252.00
Storey Kenworthy	61798V	43.82
Summit Food Service LLC	2332V	4,886.32
Times Citizen	538V	160.32
Van Wall Equipment, Inc.	2924V	34.93
Veridian Credit Union	63561V	3,571.53
Verizon Connect	100836	418.80
Verizon Wireless	63648V	1,595.74
Wilson Restaurant Supply Inc	63439V	119.93
Yulisa Garibay	100887	300.00
Z & Z Glass	62420V	1,305.00

**Grand Total:** 268,551.56

9/12/2022 8: 24: 45 AM Page 2 of 2

### HARDIN COUNTY UTILITY PERMIT APPLICATION



Permit No:		ONDARY
☑ Underground ☐ Aerial	Permanent Installation Temporary Installation	
This is a Utility Permit Application for telecommunical agrees to comply with the following permit requirements County Engineer as deemed necessary to promrequirements shall apply unless waived in writing by	ents. Compliance shall be deter ote public health, safety, and go	rmined by the sole discretion of eneral welfare. These
APPLICANT NAME: INTERSTATE POWER	R AND LIGHT	
STREET ADDRESS: 410 LAWLER STREET		
CITY: IOWA FALLS	STATE: IA	ZIP: 50126
PHONE: 641-648-7611 FAX:	CONTACT PERSON:	SERGIO MARIN
TYPE OF WORK: GAS SERVICE RETIRE!	MENT	
1. LOCATION PLAN An applicant shall file a completed location plan as a plan shall set forth the location of the proposed line oproposed installation.	an attachment to this Utility Peri on the secondary road system a	nit Application. The location and include a description of the
2. WRITTEN NOTICE At least five (5) working days prior to the proposed in written notice stating the time, date, location, and na		
3. INSPECTION The County Engineer may provide a full-time inspect with this Utility Permit. The inspector shall have the identification, to enter any installation site in the disc inspection or test that is reasonably necessary to pro-	right, during reasonable hours a charge of the inspector's official	and after showing proper duties, and to make any
4. INSPECTION FEES The applicant shall pay actual costs directly attributa Engineer. Within thirty (30) days after completion of for inspection services rendered. The applicant agre	the installation, the County Eng	ineer shall submit a statement
5. REQUIREMENTS The installation inspector shall assure that the follow	ving requirements have been m	et:
A. Construction signing shall comply with the M     B. Depth – (Add additional depth if ditch has sile of cover shall be as follows:	Manual on Uniform Traffic Control Ited to the thickness of the deportant de	ol Devices osited silt.) The minimum depth
C. Minimum roadway overhead clearance for u	tility lines shall be 20 feet.	lanuta lagata lina and abangsa

- D. The applicant shall use reference markers in the right-of-way (ROW) boundary to locate line and changes in alignment as required by the County Engineer. A permanent warning tape shall be placed one (1) foot above all underground utility lines.
- E. All tile line locations shall be marked with references located in the ROW line.
- F. No underground utility lines shall cross over a crossroad drainage structure without approval from the County Engineer.
- G. Residents along the utility route shall have uninterrupted access to the public roads. An all weather access shall be maintained for residents adjacent to the project.
- H. After construction, granular surfacing shall be added to the road by the applicant to restore the road to its original condition. After surfacing has been applied, the road surface shall be reviewed by the County Engineer once the road has been saturated, to determine if additional surfacing on the roadway by the applicant is necessary.

### 6. NON-CONFORMING WORK

The County Engineer may halt the installation at any time if the applicant's work does not meet the requirements set forth in this Utility Permit Application.

### 7. COUNTY INFRACTION

Violation of this permit is a county infraction under lowa Code Section 331.307, punishable by a civil penalty of \$100 for each violation. Each day that a violation occurs or is permitted to exist by the applicant constitutes a separate offense.

### 8. HOLD HARMLESS

The utility company shall save this county harmless of any damages resulting from the applicant's operations. A copy of a certificate of insurance naming this county as an additional insured for the permit work shall be filed in the County Engineer's Office prior to installation. The minimum limits of liability under the insurance policy shall be \$1,000,000.

### 9. PERMIT REQUIRED

No applicant shall install any lines unless such applicant has obtained a Utility Permit from the County Engineer and has agreed in writing that said installation will comply with all ordinances and requirements of the county for such work. Applicants agree to hold the county free from liability for all damage to applicant's property which occurs proximately as a result of the applicant's failure to comply with said ordinances or requirements.

### 10. RELOCATION

The applicant shall, at any time subsequent to installation of utility lines, at the applicant's own expense, relocate or remove such lines as may become necessary to conform to new grades, alignment or widening of ROW resulting from maintenance or construction operations for highway improvements.

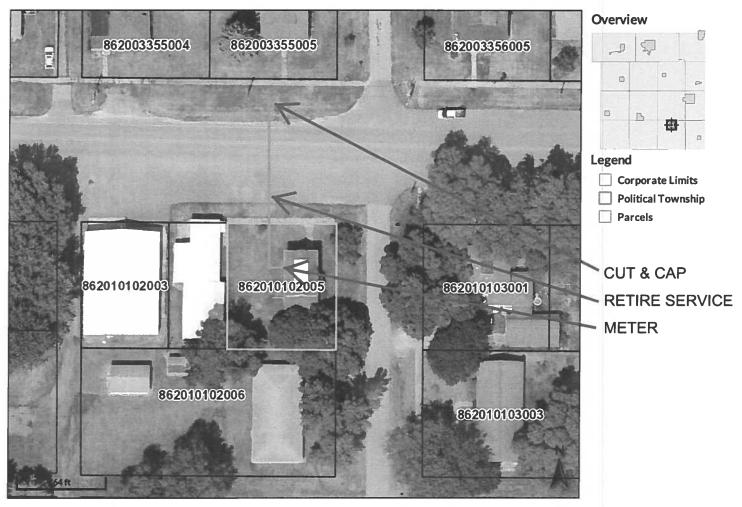
DATE: 9/2/2022	COMPANY: INTERSTATE POWER AND LIGHT
SIGNATURE: <u>Sergio Mar</u>	in
DATE: 9-7-27	COUNTY ENGINEER
APPROVAL:	
DATE:	CHAIDMAN BOARD OF SUPERVISORS

### NON-BORED INSTALLATION DETAIL

	INSTALL WITNESS POSTS	
PAVED	ROAD INSTALLATION 10'	
	SHOULDER LINE 40'	VARIES
GRAVEL	ROAD INSTALLATION	- (1. T.)
	<u> </u>	
	CENTERLINE OF ROAD	
	DRAINAGE STRUCTURE	

### 502 WEST MAIN ST, NEW PROVIDENCE

### Beacon™ Hardin County, IA



Parcel ID

862010102005

Alternate ID 80000000

R

Owner Address Providence Township, Hardin County, IA

Sec/Twp/Rng Property Address 502 W MAIN Class Acreage 29275 300th St

**NEW PROVIDENCE** 

New Providence, IA 50206 n/a

**Brief Tax Description** 

**BLOCK 12, ORIGINAL TOWN, NEW PROVIDENCE** 

BLOCK 12 N86.75' E73.5' LOT 1

(Note: Not to be used on legal documents)

Disclaimer: The maps included in this website do not represent a survey and are compiled from official records, including plats, surveys, recorded deeds, and contracts, and only contain information required for government purposes. No warranties, expressed or implied, are provided for the data herein, its use or its interpretation. Hardin County assumes no responsibility for use or interpretation of the data. Any person that relies on any information obtained from this site does so at his or her own risk. All critical information should be independently verified.

Date created: 9/2/2022 Last Data Uploaded: 9/1/2022 10:24:00 PM

Developed by Schneider

### HARDIN COUNTY HMA RESURFACING WITH MILLING

17

HAMILTON CO.

S14

32

35

32

4

27

ONE CAL

STORY CO

R-22W UNION PACIFIC ALLÍANT

R-21W

Renee McClellar

TAYLOR CAS ROLL 23210

SEY JAILON3

Signature

Date

Taylor Casey Roll
Printed or Typed Name

My license renewal date is: December 31, 2023

Pages or sheets covered by this seal:

Sheets 1 thru 5

I hereby certify that this engineering document was prepared by me or under my direct personal supervision and that I am a duly Licensed Professional Engineer under the laws of the State of Iowa.

NORTHERN NATURAL GAS PIPELINE

30

### FM-CO42(111)--55-42

Letting Date DECEMBER 20, 2022



# DEPARTMENT HIGHWAY DIVISION IOWA OF TRANSPORTATION

## FARM TO MARKET SYS **IMA RESURFACING** SYSTI Ε̈́

ON COUNTY HIGHWAY D65: FROM HAMILTON CO. LINE TO HWY 65

REFER TO THE PROPOSAL FORM FOR LIST OF APPLICABLE SPECIFICATIONS.

PROJECT TRAFFIC CONTROL PLAN

STA 0+40 - 414+30 LESS BRIDGE AT STA 361+75 LESS RR TRACKS AT STA 183+25

41,390 44.00 11.00

0.002 7.839 0.008

TOTAL PROJECT 41,335.00

7.829

MILEAGE SUMMARY

LOCATION

LIN.FT.

MILES

TRAFFIC WILL BE MAINTAINED ON A DETOUR ROUTE. HARDIN COUNTY WILL PROVIDE, MAINTAIN, AND REMOVE DETOUR ROUTE. THIS ROAD WILL BE CLOSED TO THROUGH TRAFFIC DURING CONSTRUCTION, LOCAL TRAFFIC TO ADJACENT PROPERTIES WILL BE MAINTAINED. ALL BARICADES, SIGNS, AND SAFETY CLOSURES SHALL BE FURNISHED, PLACED, AND MAINTAINED BY THE CONTRACTOR.

TRAFFIC CONTROL DEVICES, PROCEDURES, LAYOUTS, SIGNING, AND PAVEMENT MARKINGS INSTALLED WITHIN THE LIMITS OF THIS PROJECT SHALL CONFORM TO THE "MANUAL ON UNIFORM TAFFIC CONTROL DEVICES FOR STREETS AND HIGHWAYS" AS ADOPTED BY THE DEPARTMENT PER 761 OF THE IOWA ADMINISTRATIVE CODE (IAC) CHAPTER 130.

BOP STA. 0+40 VTERSECTION OF ZUBLIN AVE. AND D65

STA 183+25 UP RAILROAD CROSSING 876097U

:ADCLIFF#

6 D59

≐ת

INTERSECTION OF US HWY 65 AND D65

31

32

33

(175)<sub>32</sub>

UBBAR[ 34

27

TC-282	TC-252	TC-233	TC-213	TC-1	PV-202	PV-10	PV-3	PM-520	PM-420	PM-240	PM-120	PM-111	PM-110	NUMBER			•
10-15-19	04-21-20	10-17-17	10-18-22	10-15-19	04-21-20	04-21-20	04-16-19	10-15-19	10-15-19	04-20-21	10-21-14	04-21-20	04-21-20	DATE	THE FOLLOWING STA		
UNEVEN LANES	ROUTES CLOSED TO TRAFFIC	PAVEMENT MARKING OPERATIONS TWO-LANE	LANE CLOSURE WITH FLAGGERS	WORK NOT AFFECTING TRAFFIC (TWO-LANE OR MULTI-LANE)	HOT MIX ASPHALT RESURFACING	RUMBLE STRIP PANEL FOR INTERSECTION APPROACH	SAFETY EDGE	TWO-LANE ROADWAY WITH NO TURN LANES (TWO-WAY STOP CONDITION)	TWO-LANE ROADWAY WITH NO TURN LANES (ONE WAY STOP CONDITION)	RAILROAD CROSSING ON TWO-LANE ROADWAY	STOP LINES AND ISLANDS	SYMBOLS AND LEGENDS	LINE TYPES	TITLE	THE FOLLOWING STANDARD PLANS SHALL BE CONSIDERED APPLICABLE TO CONSTRUCTION WORK ON THIS PROJECT.	STANDARD ROAD PLANS	

	INDEX OF SHEETS
NQ	DESCRIPTION
1	TITLE SHEET
2	ESTIMATE OF QUANTITIES AND REFERENCE NOTES
ω	TYPICAL CROSS SECTIONS
4	TYPICALS AND TABULATIONS
5	SCARIFICATION DETAILS

TOTAL SHEETS - 5

PROJECT NUMBER: FM-CO42(111)--55-42

HARDIN COUNTY

2017 AADT 610-660 V.P.D

PROJECT NUMBER: FM-CO42(111)--55-42

SHEET 1 OF 5

	1.00	LS	RR PROTECTIVE LIABILITY INSURANCE FOR UNION PACIFIC RR	2595-0005150	21
	1.00	LS	MOBILIZATION	2533-4980005	20
	SEE PROPOSAL	EACH	FLAGGERS	2528-8445113	19
	1.00	LS	TRAFFIC CONTROL	2528-8445110	18
	5	EACH	SAFETY CLOSURE	2528-2518000	17
	2	EACH	PAINTED SYMBOLS AND LEGENDS, WATERBORNE CR SOLVENT-BASED	2527-9263137	16
	1,099.69	STA	PAINTED PAVEMENT MARKING, WATERBORNE/SOLVENT BASED	2527-9263109	15
	1.00	LS	CONSTRUCTION SURVEY	2526-8285000	14
	780.0	NOT	SURFACING, DRIVEWAY, CLASS A CRUSHED STONE	2315-8275025	13
	2.00	EACH	RUMBLE STRIP PANEL (HMA SURFACE)	2303-9091010	12
	12,484	EACH	PAYMENT ADJUSTMENT INCENTIVE/DISINCENTIVE FOR HMA MIXTURE FIELD VOIDS (FORMULA - BY PAY FACTOR)	2303-7000620	11
	12,484	EACH	PAYMENT ADJUSTMENT INCENTIVE/DISINCENTIVE FOR HMA MIXTURE LABORATORY VOIDS (FORMULA - BY PAY FACTOR)	2303-7000610	10
	1.00	LS	HMA PAVEMENT SAMPLE	2303-6911000	9
	1,498.10	TON	ASPHALT BINDER, PG 58-28S, STANDARD TRAFFIC	2303-1258283	8
	12,289.00	TON	HMA STANDARD TRAFFIC, SURF, 1/2" MIX, FRIC L-4	2303-1033504	7
	12,679.00	TON	HMA STANDARD TRAFFIC, INTERMEDIATE, 3/4" MIX	2303-1032750	6
	18,340.7	SY	CRACKING AND SEATING OF PCC PAVEMENT	2216-0994000	5
	4823.2	SY	PAVEMENT SCARIFICATION	2214-5145150	4
	236.4	СҮ	EXCAVATION, CLASS 13, FOR WIDENING	2213-2713300	3
,	12,347.7	NOT	CHOKE STONE BASE	2210-0475105	2
	16,134.7	TON	GRANULAR SHOULDER, TYPE B	2121-7425020	1
AS BUILT QTY.	TOTAL	UNIT	ІТЕМ	ITEM CODE	ITEM NO.
			ESTIMATED QUANTITIES		

2" SURFACE HMA, GRANULAR SHOULDERS AND PAVEMENT MARKINGS GENERAL NOTES: THIS PROJECT INVOLVES PAVEMENT SCARIFICATION, CRACK & SEAT, 2" CHOKE STONE BASE, 2" INTERMEDIATE HMA,

THE CONTRACTOR SHALL MAINTAIN CONTINUOUS PAVING. IF CONTINUOUS PAVING CANNOT BE MAINTAINED, PAVING OPERATIONS WILL BE SHUTDOWN UNTIL THE CONTRACTOR DEMONSTRATES THE ABILITY TO MAINTAIN CONTINUOUS HARDIN COUNTY WILL MARK OUT SCARIFICATION LIMITS.

THE CONTRACTOR SHALL VISIT THE SITE TO ENSURE THEY ARE FAMILIAR WITH EXISTING SITE CONDITIONS

### STIMATE REFERENCE ZF ORMATION

- THE CONTRACTOR SHALL FURNISH CLASS "A" CRUSHED STONE TO BRING THE SHOULDERS UP TO THE HEIGHT OF THE NEW HMA PAVEMENT. THE CONTRACTOR SHALL DELIVER THE STONE TO THE JOBSITE AND PLACE IT THROUGH A SPREADER. THIS MATERIAL SHALL HAVE SUFFICIENT MOISTURE TO PROPER COMPACTION.
  THE FINAL COMPACTION PASS SHALL BE MADE WITH A STEEL DOUBLE DRUM ROLLER.
  FINAL ROAD SURFACE WILL NEED TO BE BROOMED UPON COMPLETION OF THE SHOULDERING.
  ESTIMATED PROJECT QUANTITY INCLUDES AN ADDITIONAL 5% FOR ANY IRREGULARITIES.
- CHOKE STONE BASE SHALL BE A NOMINAL 2" THICKNESS AT CENTERLINE WITH A 2% CROSS SLOPE. MATERIAL DENSITY OF 140 PCF WAS USED TO CALCULATE TONNAGE. ESTIMATED PROJECT QUANTITY INCLUDES AN ADDITIONAL 5% FOR ANY CROSS SECTION IRREGULARITIES. SURFACE SHALL BE CLEANED AND TACKED BEFORE PLACING CHOKE STONE BASE.
- THIS ITEM INCLUDES ALL MATERIAL TO BE REMOVED FROM THE EXISTING GRAVEL SURFACED SIDE ROAD INTERSECTIONS.THE GRAVEL SHALL BE REMOVED TO ALLOW AN AVERAGE OF 7" HMA TO BE PLACED AT THE SIDE ROAD INTERSECTION.
  ALL GRAVEL MATERIAL CAN BE LEFT ON SITE AND USED ON THE EXISTING GRAVEL ROAD AS A TIE INTO THE NEW HMA SURFACE.
  SEE FILLET FOR NON-PAVED SIDE ROAD DETAIL ON SHEET 4 FOR LOCATIONS.
- SCARIFIED TIE-IN HEADERS ARE TO BE MADE AT THE BEGINNING AND END OF PROJECT, RR TRACKS, AND BRIDGE. EXISTING PAVEMENT IS HMA. SEE SHEETS 4 AND 5 FOR TIE-IN HEADER AND RUNOUT DETAILS. THIS ITEM ALSO INCLUDES MILLING HEADER AT EXISTING HMA DRIVEWAY AT 18473 CO. HIGHWAY DE5.

  18473 CO. HIGHWAY DE5.

  SCARIFIED MATERIAL TO BE LOADED DIRECTLY INTO TRUCKS AND SHALL BECOME PROPERTY OF THE CONTRACTOR.

  IMMEDIATELY FOLLOWING THE SCARIFICATION OF ROADWAY HEADER LOCATIONS, THE CONTRACTOR SHALL PLACE A WEDGE OF MILLINGS ALONG THE HEADERS TO MAINTAIN TRAFFIC AND TO PROTECT THE EDGES OF THE ADJACENT ROADWAY.
- 5 USE A SPACING OF 2 TO 3 FEET. AVOID INDUCING CRACKING CLOSER THAN CONCRETE.  $2rac{1}{2}$  FEET FROM AN EXISTING CRACK OR JOINT OR DETERIORATED
- 6 A. THE FINAL MIXTURE SIZE OF THE HMA MATERIAL SHALL BE 3/4". CERTIFIED PLANT INSPECTION IS REQUIRED.

B. ITEM 7 B,C,D, AND E SHALL ALSO APPLY.

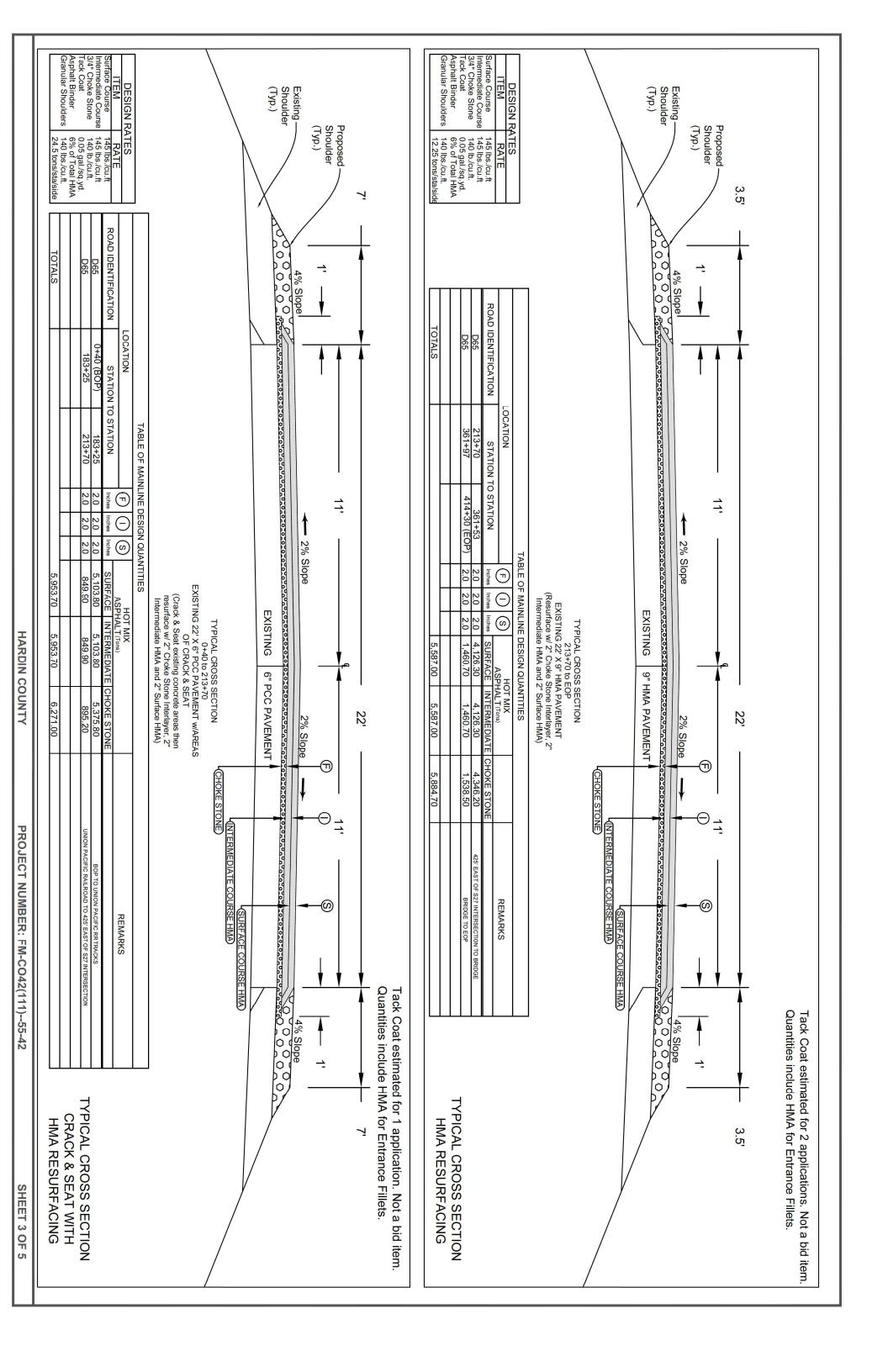
- 7 A. THE FINAL MIXTURE SIZE OF THE HMA MATERIAL SHALL BE ½" AND SHALL CONTAIN NOT LESS THAN 75% CRUSHED PARTICLES. CERTIFIED PLANT INSPECTION IS REQUIRED.
- B. CONTRACTOR SHALL CONSTRUCT HMA PAVEMENT AS SHOWN IN THE TYPICAL CROSS SECTION ON SHEET 3 WITH A SINGLE LANE PICK-UP PAVER EQUIPPED WITH AN AUTOMATIC SCREED CONTROL. C. MATERIAL FOR FILLETS AT ENTRANCES AND ASPHALT RUNOUTS AT GRAVEL INTERSECTIONS IS INCLUDED.
- D. A WEIGHT OF 145 POUNDS PER CUBIC FOOT WAS USED TO ESTIMATE THE QUANTITY FOR THE HMA
- E. THE MAT SHALL BE CLEANED AND TACKED BETWEEN LIFTS WITH CSS-1 APPLIED AT A RATE OF 0.06 GALLON PER SQUARE YARD. TACK OF FILLETS AND ASPHALT RUNOUTS SHALL BE INCLUDED IN THIS OPERATION.
- FOR ESTIMATING PURPOSES, THE BASIC ASPHALT BINDER CONTENT FOR THE INTERMEDIATE AND SURFACE MIX SHALL BE 6%
- 9 NCLUDES DELIVERING SAMPLES TO THE IOWA D.O.T. DISTRICT 1 MATERIALS OFFICE IN AMES.
- 12 REFER TO STANDARD ROAD PLAN PV-10 REGARDING RUMBLE STRIP DETAILS. FIRST RUMBLE STRIP PANEL LOCATED 200 FEET IN ADVANCE OF STOP AHEAD SIGN. SECOND RUMBLE STRIP PANEL LOCATED 75% OF THE DISTANCE FROM STOP AHEAD SIGN TO THE STOP SIGN. METHOD OF MEASUREMENT: THE ENGINEER WILL COUNT EACH RUMBLE STRIP PANEL CONSTRUCTED. BASIS OF PAYMENT WILL BE CONTRACT UNIT PRICE FOR EACH RUMBLE STRIP PANEL CUT.
- 3 GRANULAR SURFACING SHALL CONSIST OF CLASS "A" CRUSHED STONE. INCLUDES GRANULAR SURFACING FOR DRIVEWAYS AND FIELD ENTRANCES. BID PRICE INCLUDES FURNISHING, DELIVERY, PLACING AND COMPACTION. FINAL ROAD SURFACE WILL NEED TO BE BROOMED UPON COMPLETION OF DRIVEWAY SURFACING. ESTIMATED AT 15 TON PER DRIVEWAY.
- 4 CONTRACTOR SHALL LOCATE AND PRESERVE ALL LAND SURVEY CONTROL MONUMENTS LOCATED IN THE PROJECT AREA. SURVEY RECORDS ARE AVAILABLE AT THE COUNTY RECORDER AND COUNTY ENGINEER OFFICES. UPDATED CORNER CERTIFICATES AND MONUMENT PRESERVATION CERTIFICATES SHALL BE SUBMITTED TO HARDIN COUNTY UPON COMPLETION OF THE PROJECT. ALL OTHER CONSTRUCTION STAKING SHALL BE PERFORMED BY HARDIN COUNTY.
- 5 SEE TAB 108-22 ON SHEET 4. ALL YELLOW CENTERLINE MARKINGS AND WHITE EDGE LINE MARKINGS ARE ESTIMATED FOR ONE APPLICATION
- REFER TO TAB 108-29 ON SHEET 4 FOR MORE INFORMATION.


6

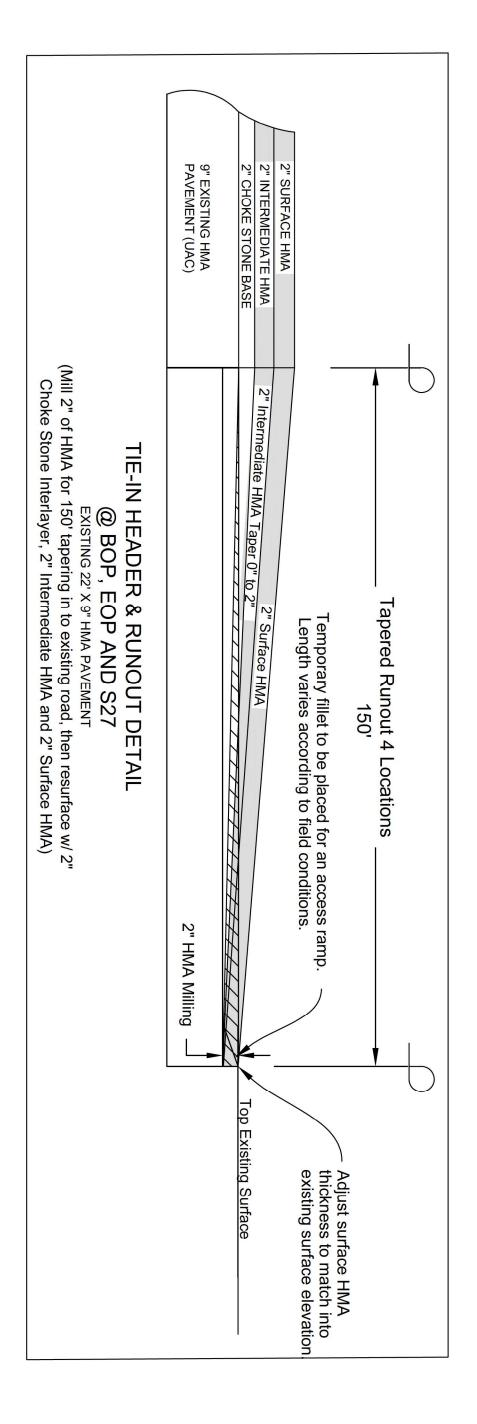
- 17 REFER TO STANDARD ROAD PLAN TC-252 FOR DETAILS. SAFETY CLOSURES SHALL BE PLACED AT THE BOP, EOP, S27 AND E AVE
- ROAD WILL BE CLOSED TO TRAFFIC. SEE SHEET 1 FOR TRAFFIC CONTROL PLAN.

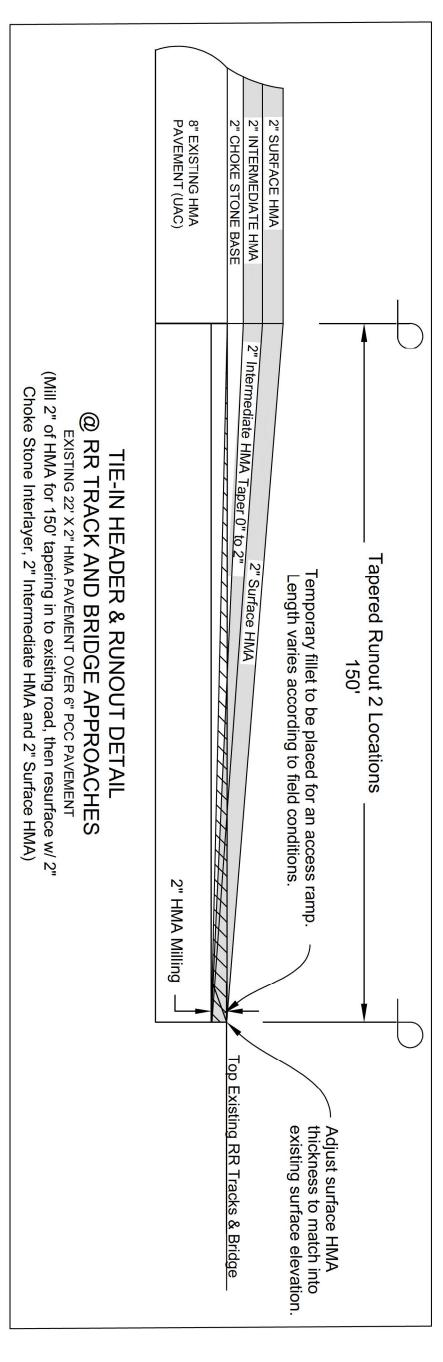
8

REFER TO THE APPLICABLE DS FOR CONSTRUCTION OR MAINTENANCE WORK ON RAILROAD RIGHT-OF-WAY (UNION PACIFIC RAILROAD) FOR ADDITIONAL INFORMATION. DOT CROSSING NUMBER 876097U.









--55-42

Where upon Board Memberadopted:	moved that the following resolution be
RESOL	UTION NO. 2022-36
CONVEYANCE OF I	NTEREST IN REAL PROPERTY
<b>WHEREAS,</b> Hardin County, after duly g August 31, 2022, to sell the below-describ	iving notice and public hearing, held an auction on bed land by Quit Claim Deed;
	f Lot 1, Slayton Farm Plat, Iowa Falls, also the East 33 of the above-described real property. Section 14, Twp
WHEREAS, Adam Seward was the high	bidder at the auction; and
WHEREAS, Adam Seward has directed Honey Creek Land Improvement;	Hardin County to prepare the deed listing the owner as
•	ED by the Board of Supervisors of Hardin County, ve-described property to Honey Creek Land
The motion was seconded by Board Mem consideration thereof, the roll was called a	ber and after due and the following Board Members voted:
Ayes: Nays: Absent: Abstain:	
Whereupon, the Chair of the Board of Supadopted this 14 <sup>th</sup> day of September, 2022.	pervisors declared said Resolution duly passed and
BJ Hoffman, Chair Board of Supervisors	
Attest:	
Jolene Pieters Hardin County Auditor	

### SPACE ABOVE LINE FOR RECORDER'S USE

**Prepared by:** Darrell G. Meyer, 1201 14<sup>th</sup> Avenue, Eldora, IA 50627 Phone: (641) 939-8118 **Taxpayer is:** Honey Creek Land Improvement, 29754 300<sup>th</sup> Street, New Providence, IA 50206

Return Document to: Hardin County Auditor's Office, Eldora, IA 50627

Hardin County, Iowa

### **QUIT CLAIM DEED**

For the consideration of Four Thousand Dollars (\$4,000.00) and other valuable consideration, **Hardin County, Iowa** does hereby Quit Claim to Honey Creek Land Improvement, all our right, title, interest, estate, claim and demand in the following described real estate in Hardin County, Iowa:

The West 110 feet of the North 196 feet of Lot 1, Slayton Farm Plat, Iowa Falls, also the East 33 feet of the roadway adjacent to and west of the above described real property. Section 14, Twp 89 North, Range 21 West.

EXEMPT FROM TRANSFER TAX - §428A.2(19), Code of Iowa

Each of the undersigned relinquishes all rights of dower, homestead and distributive share in and to the real estate.

Words and phrases herein, including acknowledgment hereof, shall be construed as in the singular or plural number, and as masculine or feminine gender, according to the context.

# By: \_\_\_\_\_\_ Attest: \_\_\_\_\_\_ Jolene Pieters, County Auditor STATE OF IOWA, HARDIN COUNTY, ss: On this \_\_\_\_\_ day of September. 2022, before me, the undersigned, a Notary Public in and for the State of Iowa, personally appeared BJ Hoffman and Jolene Pieters, to me personally known, who, being by me duly sworn, did say that he is the Chairperson of the Board of Supervisors and that she is the County Auditor, respectively, of the County of Hardin, Iowa; that the instrument was signed on behalf of the County, by authority of its Board of Supervisors, as contained in Resolution No. 2022\_\_\_\_\_ passed by the Board of Supervisors on the \_\_\_\_\_ day of September, 2022; and BJ Hoffman and Jolene Pieters acknowledged the execution of the instrument to be their voluntary act and

deed and the voluntary act and deed of the County	y, by it voluntarily executed.
	Notary Public in and for said State

### COUNTY RECORDER'S REPORT OF FEES COLLECTED (See Chapter 342, Code)

State of IOWA SS: HARDIN COUNTY County of TO: The Board of Supervisors of HARDIN COUNTY I, LORI S. KADNER, Recorder of the above-named County and State, do hereby certify that the following is a true and correct statement of the fees collected by me in my office for the period of August 1st, 2022 through August 31st, 2022 and the same has been paid to the County Treasurer. All of which is respectfully submitted. JOLENE PIETERS **COUNTY AUDITOR** CHAIRMAN **BOARD OF SUPERVISORS** 

### **Recorder's Monthly Report to the Treasurer**

08/01/2022 to 08/31/2022

Liability		
Account Number	Description	Ne
0001-1-07-8000-400000-2	Use Tax-DOR	(\$3,306.18)
0001-1-07-8000-400000-3	State Sales Tax-DOR	(\$3,921.00)
0001-1-07-8000-400000-4	Local Option Tax-DOR	(\$653.50)
0001-1-07-8000-402000	RVVRS Boat Registration Fees - State	(\$759.50)
0001-1-07-8000-402001-1	RVVRS Boat Titles - State	(\$18.00)
0001-1-07-8000-402001-2	RVVRS Boat Titles - DOR	(\$60.00)
0001-1-07-8000-402002-1	RVVRS Boat Liens - State	(\$6.00)
0001-1-07-8000-402002-2	RVVRS Boat Liens - DOR	(\$20.00)
0001-1-07-8000-403000-1	Hunting & Fishing Fees-State	(\$312.00)
0001-1-07-8000-404000-2	Real Estate Transfer Tax-State	(\$9,620.21)
0001-1-07-8000-406000-1	Vitals Certified Copies-State	(\$1,254.00)
0001-1-07-8000-407000-1	ATV Registration Fees-State	(\$520.00)
0001-1-07-8000-407000-2	ATV Titles-State	(\$162.50)
0001-1-07-8000-407000-3	ATV Liens-State	(\$39.00)
0004 4 07 0000 443004 4	Advantage Library Otale	(\$46E 00)
0001-1-07-8000-413001-1 Total  Revenue	Marriage License-State	(\$465.00) (\$21,116.89)
Total Revenue		(\$21,116.89)
Total  Revenue  Account Number	Description	(\$21,116.89) Net
Total  Revenue  Account Number  0001-1-07-8000-400000	Description Recording of Instruments	(\$21,116.89) Net (\$7,335.00)
Total  Revenue  Account Number  0001-1-07-8000-400000  0001-1-07-8000-400000-1	Description Recording of Instruments Over Payment	(\$21,116.89) Net (\$7,335.00) (\$6.80)
Total  Revenue  Account Number  0001-1-07-8000-400000  0001-1-07-8000-400001	Description Recording of Instruments Over Payment RVVRS Boat Titles - County	(\$21,116.89)  Net (\$7,335.00) (\$6.80) (\$60.00)
Total  Revenue  Account Number  0001-1-07-8000-400000  0001-1-07-8000-400001  0001-1-07-8000-402001  0001-1-07-8000-402002	Description  Recording of Instruments  Over Payment  RVVRS Boat Titles - County  RVVRS Boat Liens - County	(\$21,116.89)  Net (\$7,335.00) (\$6.80) (\$60.00) (\$20.00)
Total  Revenue  Account Number  0001-1-07-8000-400000  0001-1-07-8000-400001  0001-1-07-8000-402001  0001-1-07-8000-402002  0001-1-07-8000-403000	Description  Recording of Instruments  Over Payment  RVVRS Boat Titles - County  RVVRS Boat Liens - County  Hunting & Fishing Fees-County	(\$21,116.89)  Net (\$7,335.00) (\$6.80) (\$60.00) (\$20.00) (\$13.00)
Total  Revenue  Account Number  0001-1-07-8000-400000  0001-1-07-8000-402001  0001-1-07-8000-402002  0001-1-07-8000-403000  0001-1-07-8000-404000	Description Recording of Instruments Over Payment RVVRS Boat Titles - County RVVRS Boat Liens - County Hunting & Fishing Fees-County Real Estate Transfer Tax-County	(\$21,116.89)  Net (\$7,335.00) (\$6.80) (\$60.00) (\$20.00) (\$13.00) (\$2,005.39)
Total  Revenue  Account Number  0001-1-07-8000-400000  0001-1-07-8000-402001  0001-1-07-8000-402002  0001-1-07-8000-403000  0001-1-07-8000-404000  0001-1-07-8000-404000	Description Recording of Instruments Over Payment RVVRS Boat Titles - County RVVRS Boat Liens - County Hunting & Fishing Fees-County Real Estate Transfer Tax-County Vitals Certified Copies-County	(\$21,116.89)  Net (\$7,335.00) (\$6.80) (\$60.00) (\$20.00) (\$13.00) (\$2,005.39) (\$456.00)
Total  Revenue  Account Number  0001-1-07-8000-400000  0001-1-07-8000-402001  0001-1-07-8000-402002  0001-1-07-8000-403000  0001-1-07-8000-404000  0001-1-07-8000-406000  0001-1-07-8000-407000	Description Recording of Instruments Over Payment RVVRS Boat Titles - County RVVRS Boat Liens - County Hunting & Fishing Fees-County Real Estate Transfer Tax-County Vitals Certified Copies-County ATV Writing Fees(\$5.00)-County	(\$21,116.89)  Net (\$7,335.00) (\$68.0) (\$60.00) (\$20.00) (\$13.00) (\$2,005.39) (\$456.00) (\$155.00)
Total  Revenue  Account Number  0001-1-07-8000-400000  0001-1-07-8000-402001  0001-1-07-8000-402002  0001-1-07-8000-403000  0001-1-07-8000-404000  0001-1-07-8000-406000  0001-1-07-8000-407000  0001-1-07-8000-408000	Description Recording of Instruments Over Payment RVVRS Boat Titles - County RVVRS Boat Liens - County Hunting & Fishing Fees-County Real Estate Transfer Tax-County Vitals Certified Copies-County ATV Writing Fees(\$5.00)-County RVVRS Writing Fees - County	(\$21,116.89)  Net (\$7,335.00) (\$6.80) (\$60.00) (\$20.00) (\$13.00) (\$2,005.39) (\$456.00) (\$155.00) (\$102.50)
Total  Revenue  Account Number  0001-1-07-8000-400000  0001-1-07-8000-402001  0001-1-07-8000-402002  0001-1-07-8000-403000  0001-1-07-8000-404000  0001-1-07-8000-406000  0001-1-07-8000-407000  0001-1-07-8000-408000  0001-1-07-8000-408000  0001-1-07-8000-410000	Description Recording of Instruments Over Payment RVVRS Boat Titles - County RVVRS Boat Liens - County Hunting & Fishing Fees-County Real Estate Transfer Tax-County Vitals Certified Copies-County ATV Writing Fees(\$5.00)-County RVVRS Writing Fees - County Auditor's Transfer Fees - \$5.00	(\$21,116.89)  Net (\$7,335.00) (\$6.80) (\$60.00) (\$20.00) (\$13.00) (\$2,005.39) (\$456.00) (\$155.00) (\$155.00) (\$565.00)
Total  Revenue  Account Number  0001-1-07-8000-400000  0001-1-07-8000-402001  0001-1-07-8000-402002  0001-1-07-8000-403000  0001-1-07-8000-404000  0001-1-07-8000-406000  0001-1-07-8000-408000  0001-1-07-8000-408000  0001-1-07-8000-413001	Description Recording of Instruments Over Payment RVVRS Boat Titles - County RVVRS Boat Liens - County Hunting & Fishing Fees-County Real Estate Transfer Tax-County Vitals Certified Copies-County ATV Writing Fees(\$5.00)-County RVVRS Writing Fees - County Auditor's Transfer Fees - \$5.00 Marriage License-County	(\$21,116.89)  Net (\$7,335.00) (\$6.80) (\$60.00) (\$20.00) (\$13.00) (\$2,005.39) (\$456.00) (\$155.00) (\$102.50) (\$565.00) (\$60.00)
Total  Revenue  Account Number  0001-1-07-8000-400000  0001-1-07-8000-402001  0001-1-07-8000-402002  0001-1-07-8000-403000  0001-1-07-8000-404000  0001-1-07-8000-406000  0001-1-07-8000-406000  0001-1-07-8000-408000  0001-1-07-8000-413001  0001-1-07-8000-413001  0001-1-07-8000-550000	Description Recording of Instruments Over Payment RVVRS Boat Titles - County RVVRS Boat Liens - County Hunting & Fishing Fees-County Real Estate Transfer Tax-County Vitals Certified Copies-County ATV Writing Fees(\$5.00)-County RVVRS Writing Fees - County Auditor's Transfer Fees - \$5.00 Marriage License-County Photocopy/Fax Fees	(\$21,116.89)  Net (\$7,335.00) (\$6.80) (\$60.00) (\$20.00) (\$13.00) (\$2,005.39) (\$456.00) (\$155.00) (\$102.50) (\$565.00) (\$60.00) (\$143.50)
Total  Revenue  Account Number  0001-1-07-8000-400000  0001-1-07-8000-402001  0001-1-07-8000-402002  0001-1-07-8000-403000  0001-1-07-8000-404000  0001-1-07-8000-406000  0001-1-07-8000-407000  0001-1-07-8000-408000  0001-1-07-8000-413001  0001-1-07-8000-413001  0001-1-07-8000-550000  0024-1-07-0000-414000	Description Recording of Instruments Over Payment RVVRS Boat Titles - County RVVRS Boat Liens - County Hunting & Fishing Fees-County Real Estate Transfer Tax-County Vitals Certified Copies-County ATV Writing Fees(\$5.00)-County RVVRS Writing Fees - County Auditor's Transfer Fees - \$5.00 Marriage License-County Photocopy/Fax Fees Document Management Fees	(\$21,116.89)  Net (\$7,335.00) (\$6.80) (\$60.00) (\$20.00) (\$13.00) (\$2,005.39) (\$456.00) (\$155.00) (\$102.50) (\$565.00) (\$60.00) (\$143.50) (\$316.00)
Total  Revenue  Account Number  0001-1-07-8000-400000  0001-1-07-8000-402001  0001-1-07-8000-402002  0001-1-07-8000-403000  0001-1-07-8000-404000  0001-1-07-8000-406000  0001-1-07-8000-406000  0001-1-07-8000-408000  0001-1-07-8000-413001  0001-1-07-8000-413001  0001-1-07-8000-550000	Description Recording of Instruments Over Payment RVVRS Boat Titles - County RVVRS Boat Liens - County Hunting & Fishing Fees-County Real Estate Transfer Tax-County Vitals Certified Copies-County ATV Writing Fees(\$5.00)-County RVVRS Writing Fees - County Auditor's Transfer Fees - \$5.00 Marriage License-County Photocopy/Fax Fees	(\$21,116.89)  Net (\$7,335.00) (\$6.80) (\$60.00) (\$20.00) (\$13.00) (\$2,005.39) (\$456.00) (\$155.00) (\$102.50) (\$565.00) (\$60.00) (\$143.50)

### **Recorder's Monthly Report to the Treasurer**

08/01/2022 to 08/31/2022

Range Summary Range	Account	Net
Department of Revenue		
	0001-1-07-8000-400000-4 Local Option Tax-DOR	(\$653.50)
	0001-1-07-8000-400000-3 State Sales Tax-DOR	(\$3,921.00)
	0001-1-07-8000-400000-2 Use Tax-DOR	(\$3,306.18)
	0001-1-07-8000-402002-2 RVVRS Boat Liens - DOR	(\$20.00)
	0001-1-07-8000-402001-2 RVVRS Boat Titles - DOR	(\$60.00)
	0001-1-07-8000-404000-2 Real Estate Transfer Tax- State	(\$9,620.21)
Department of Revenue		(\$17,580.89)
Hunting and Fishing		
	0001-1-07-8000-403000 Hunting & Fishing Fees- County	(\$13.00)
	0001-1-07-8000-403000-1 Hunting & Fishing Fees- State	(\$312.00)
Hunting and Fishing		(\$325.00)
Marriage Application	0001-1-07-8000-413001-1 Marriage License-State	(\$465.00)
	• • • • • • • • • • • • • • • • • • • •	(\$465.00)
Mawings Application	0001-1-07-8000-413001 Marriage License-County	(\$60.00)
Marriage Application		(\$525.00)
RVVRS County	0001-1-07-8000-408000 RVVRS Writing Fees - County	(\$102.50)
	0001-1-07-8000-402001 RVVRS Boat Titles - County	(\$60.00)
	0001-1-07-8000-407000 ATV Writing Fees(\$5.00)- County	(\$155.00)
vilv.	0001-1-07-8000-402002 RVVRS Boat Liens - County	(\$20.00)
RVVRS County		(\$337.50)
RVVRS State		
	0001-1-07-8000-402002-1 RVVRS Boat Liens - State	(\$6.00)
	0001-1-07-8000-402000 RVVRS Boat Registration Fees - State	(\$759.50)
	0001-1-07-8000-402001-1 RVVRS Boat Titles - State	(\$18.00)
	0001-1-07-8000-407000-2 ATV Titles-State	(\$162.50)
	0001-1-07-8000-407000-1 ATV Registration Fees- State	(\$520.00)
	0001-1-07-8000-407000-3 ATV Liens-State	(\$39.00)
RVVRS State		(\$1,505.00)
Transfer Tax		
	0001-1-07-8000-404000 Real Estate Transfer Tax- County	(\$2,005.39)
	0001-1-07-8000-404000-2 Real Estate Transfer Tax- State	(\$9,620.21)
Transfer Tax		(\$11,625.60)
Vitals Certified Copies		
	0001-1-07-8000-406000-1 Vitals Certified Copies- State	(\$1,254.00)
	0001-1-07-8000-406000 Vitals Certified Copies- County	(\$456.00)
Vitals Certified Copies		(\$1,710.00)

### **Jolene Pieters**

From:

noreply@civicplus.com

Sent:

Friday, September 9, 2022 1:39 PM

To:

Jolene Pieters

Subject:

Online Form Submittal: Application for Use of Hardin County Courthouse Grounds

### Application for Use of Hardin County Courthouse Grounds

Event		
Date of Use	10/2/2022	
End Date	10/2/2022	
Time Requested	2:30 PM - 3:30 PM	
Name of Event:	Life Chain	
Type of Event:	Prolife Event	
Organization Information		
Group Requesting Use:	Life Chain	
Name of Person Responsible:	Ken Nason	
Address:	21231 220th St, Hubbare, IA 50122	
Phone #:	641 864-3597	
Fax:	Field not completed.	
Email:	kebe@netins.net	
Has this organization used the Courthouse grounds for other events?	Yes	
If yes, please list functions and dates:	Life Chain. Yearly October 20022022	
Event Details		
Courthouse Grounds Area	Sidewalk north side of Courthouse	
Is the event open to the general public?	Yes	

Number of participants expected:	15
What equipment will be used on the Courthouse grounds?	Posters held by participants,.
When will the equipment be set up?	2:10 pm
If held outside, will food be served for a fee?	No
If yes, has the appropriate Health Department permit been obtained?	Field not completed.
A liability insurance policy naming Hardin County as an "additional insured" is required in the amount of:	Field not completed.
Does this group have liability insurance to cover this event?	No
	(Section Break)
Courthouse grounds will be for all damages, expenses, participates in this schedule	Use of Courthouse Grounds. I understand that eleft in a clean and neat condition after use. I am liable and loss caused by any person who attends or ed event. By signing this application, I agree to defend anty regarding any damage which may occur as a result
Electronic Signature of Applicant	By selecting this option the applicant indicates agreement with and understanding of the application process, policies, and requirements.
Date	9/9/2022

Email not displaying correctly? View it in your browser.

For County Use Only